Proposed Research Greenhouse FOR Urban Ecological Systems Australia Cobbitty Road, Plan # 833397

ARCHITECTURAL DRAWING SCHEDULE			
Sheet	Title		
A01	Cover Sheet, Locality Information		
A02	Site Plan		
A03	Stage 2 Overall Floor plan		
A04	Stage 2 Part Flor Plan 1		
A05	Stage 2 Part Flor Plan 2		
A06	Stage 2 Part Flor Plan 3		
A07	Stage 2 Part Flor Plan 4		
A08	Approved Northern Elevation		
A09	Proposed Northern Elevation		
A10	Western Elevations		
A11	Eastern Elevations		
A12	Approved Southern Elevation		
A13	Proposed Southern Elevation		
A14	Stage 2 Perspectives		





P 08 9948 4607 | F 08 9918 8113 | ABN 51 083050024 | III www.bennettdesign.com.au | contact@bennettdesign.com.au | JAS-ANZ | J

Description

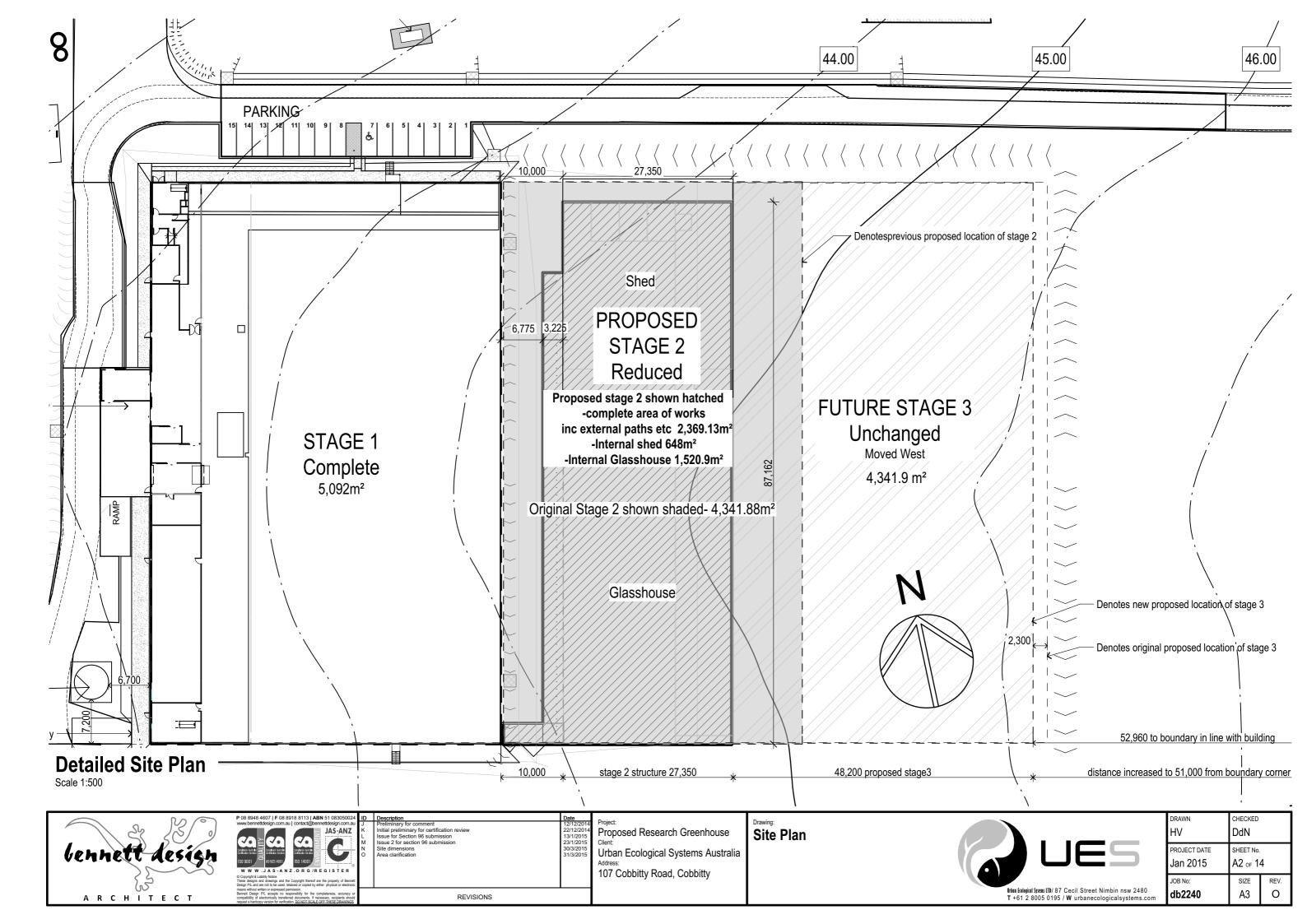
Preliminary for comment
Initial preliminary for certification review
Issue for Section 96 submission
Issue 2 for section 96 submission

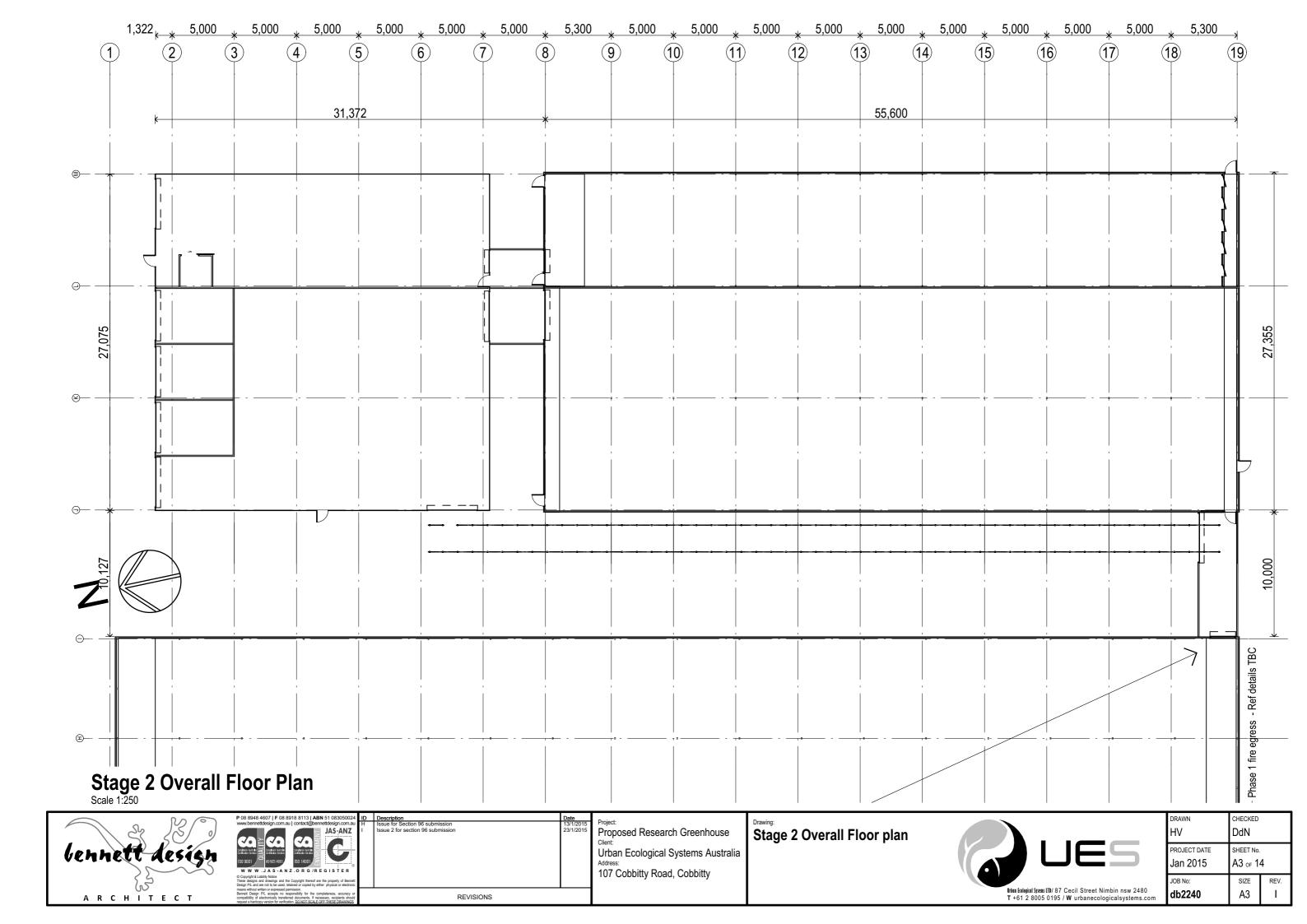
Project:
Proposed Research Greenhouse
Client:
Urban Ecological Systems Australia
Address:
107 Cobbitty Road, Cobbitty

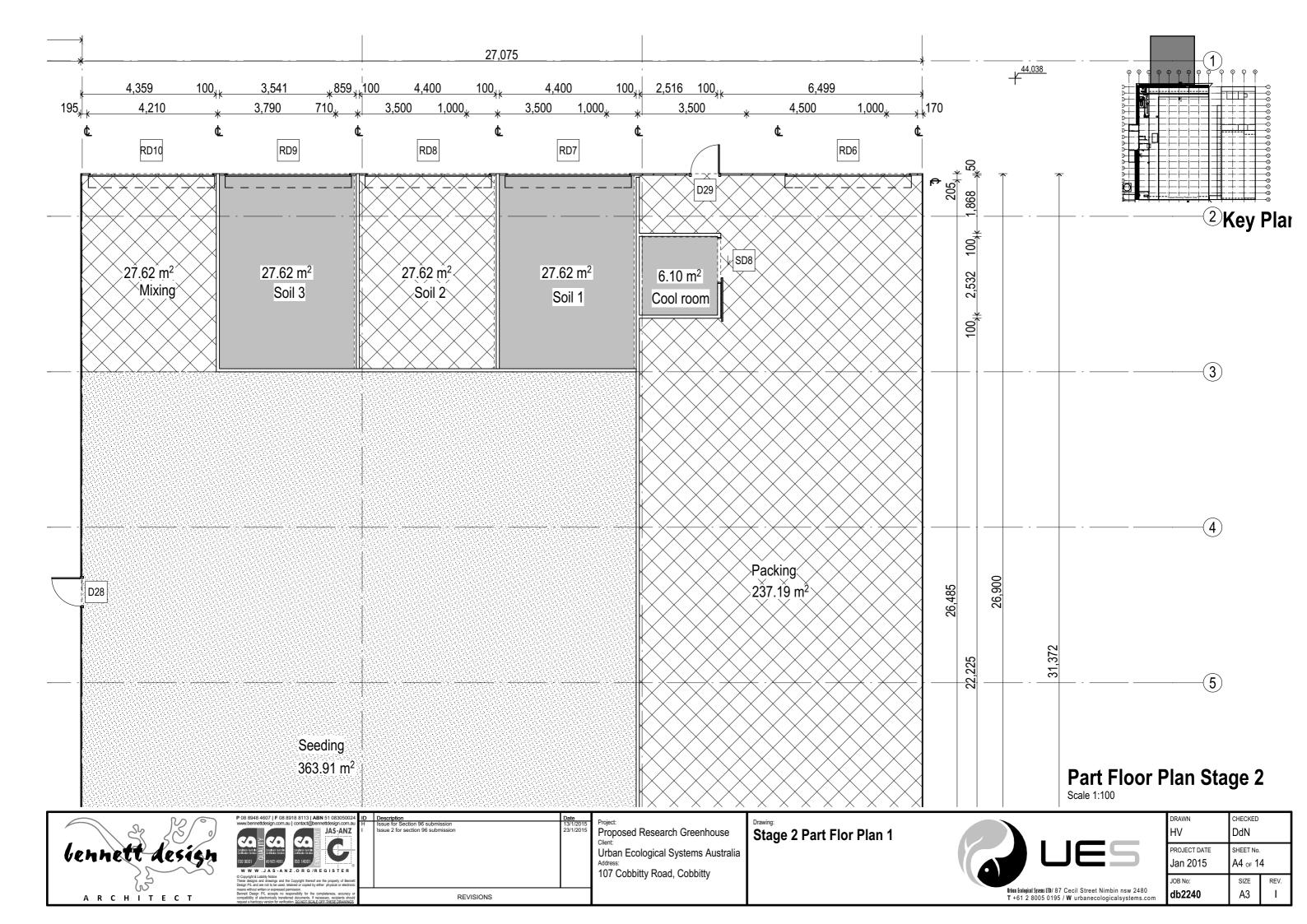
Cover Sheet, Locality Information

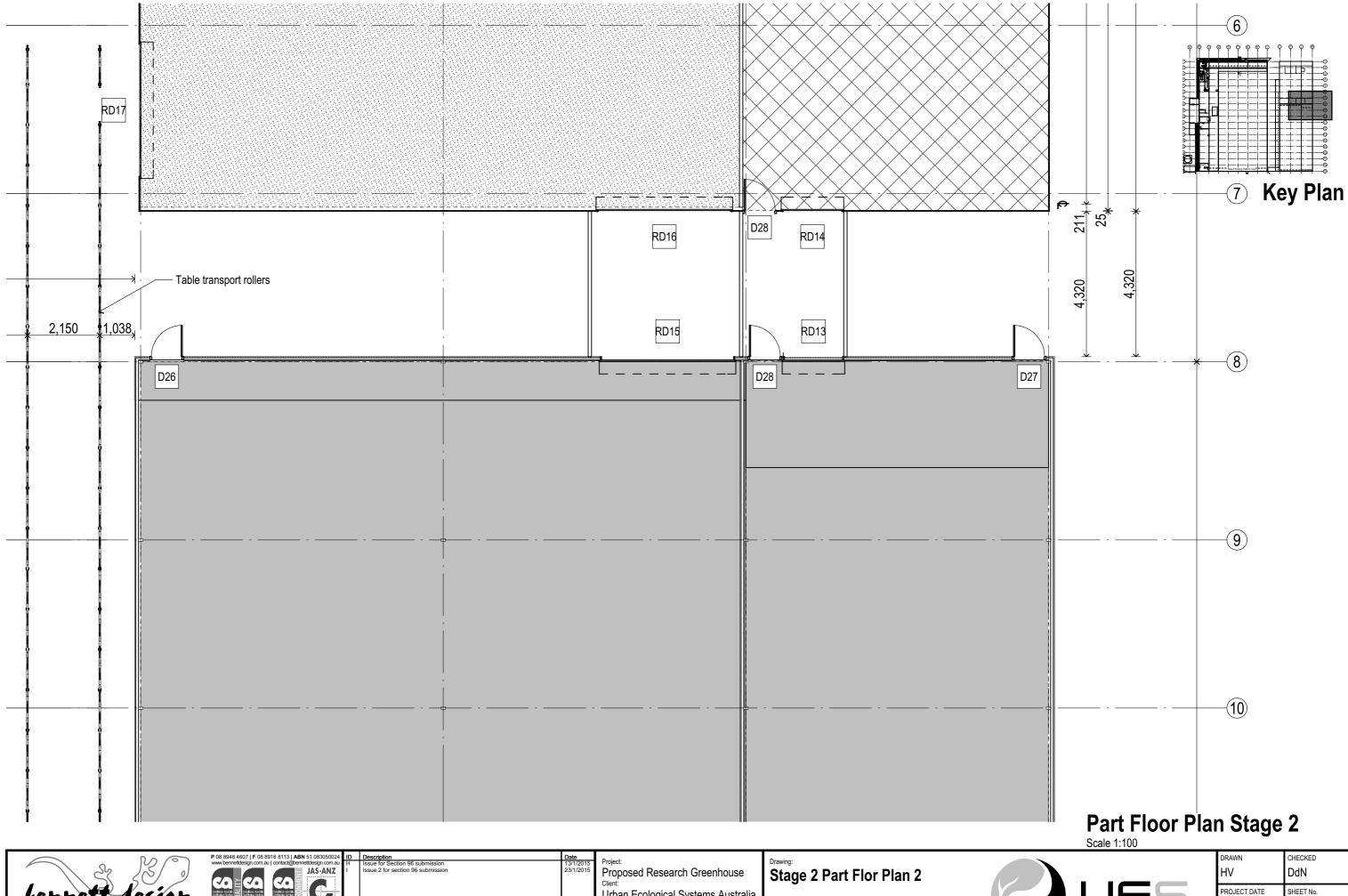


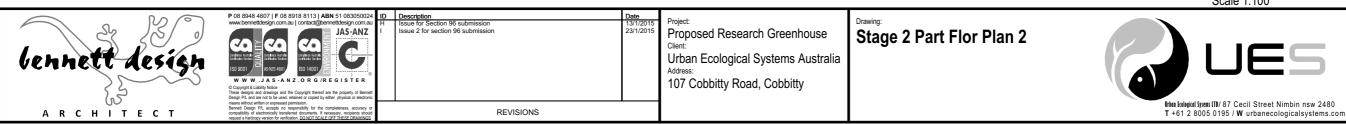
	DRAWN	CHECKED	
	HV	DdN	
	PROJECT DATE	SHEET No.	
	Jan 2015	A1 of 14	
	JOB No:	SIZE	REV.
80 s.com	db2240	A3	М











Jan 2015

db2240

A5 of 14

SIZE

A3



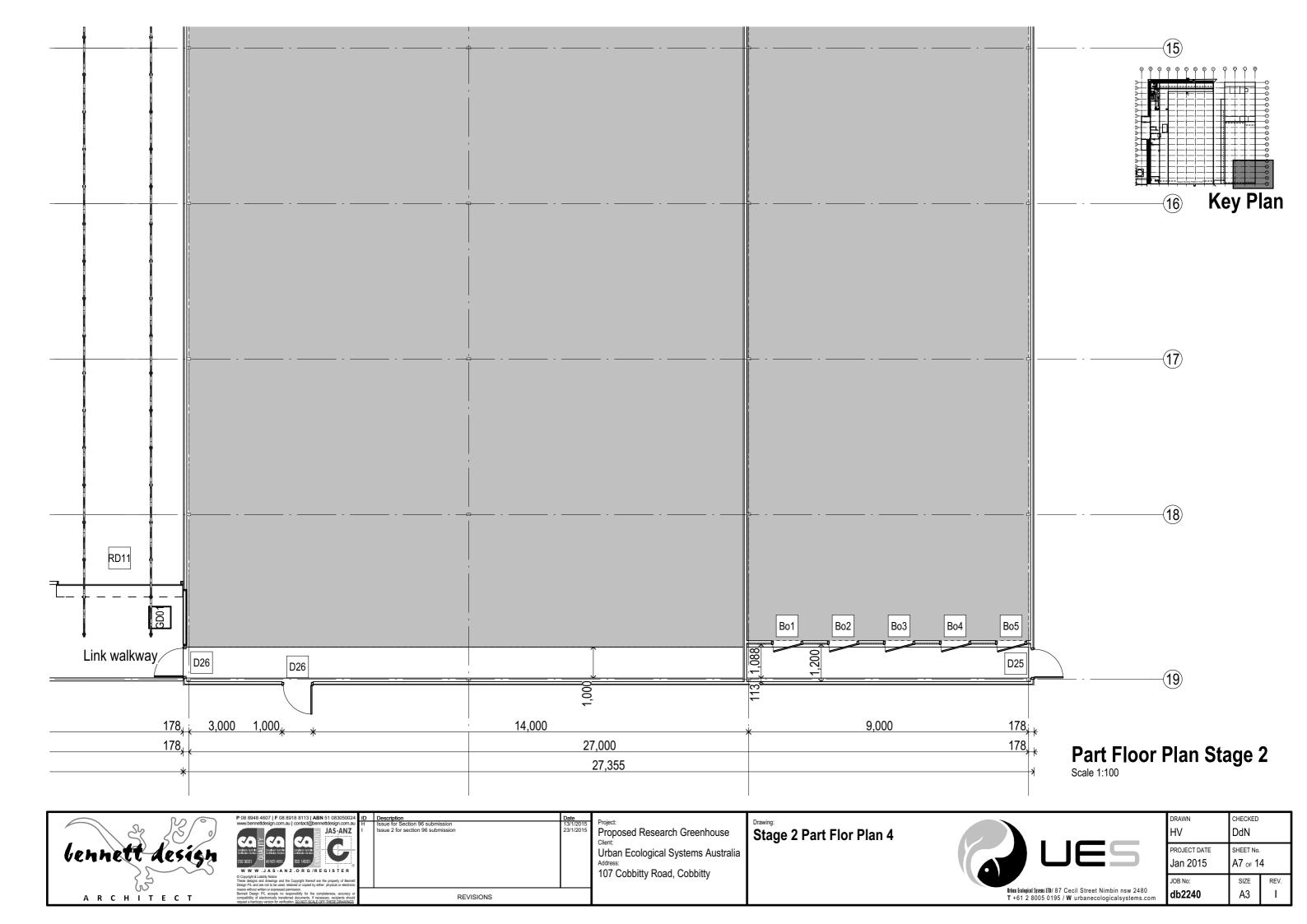


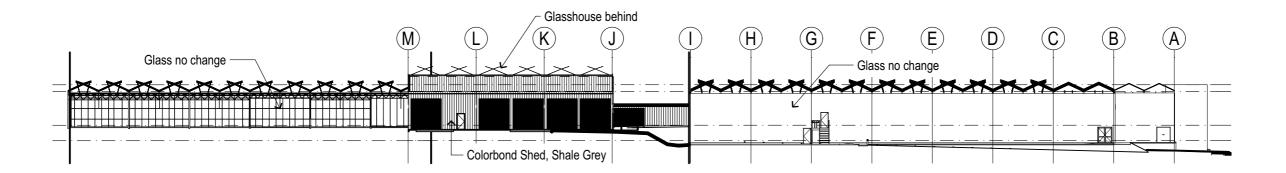


107 Cobbitty Road, Cobbitty

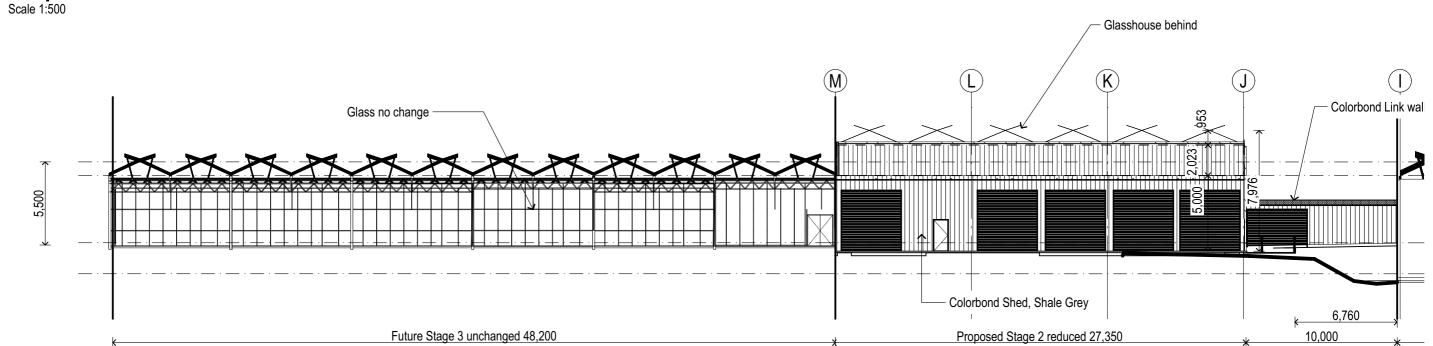


DRAWN HV	CHECKED DdN	
PROJECT DATE Jan 2015	SHEET No. A6 of 14	
JOB No: db2240	SIZE A3	REV.

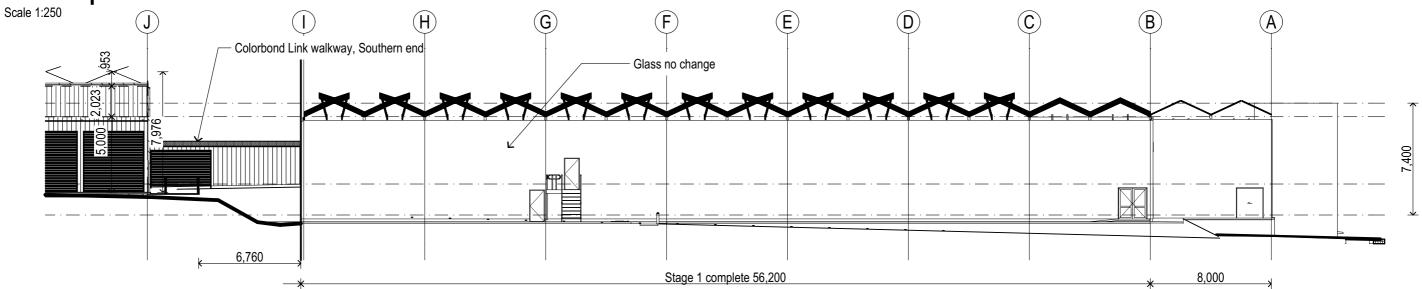




Proposed Northern Elevation Scale 1:500



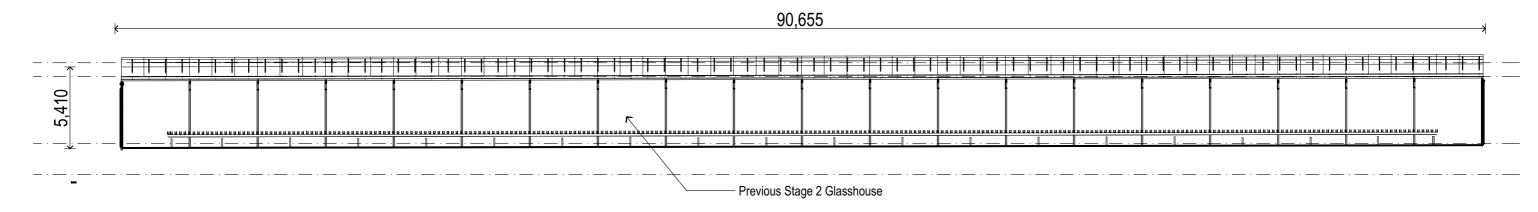
Part Proposed Northern Elevation



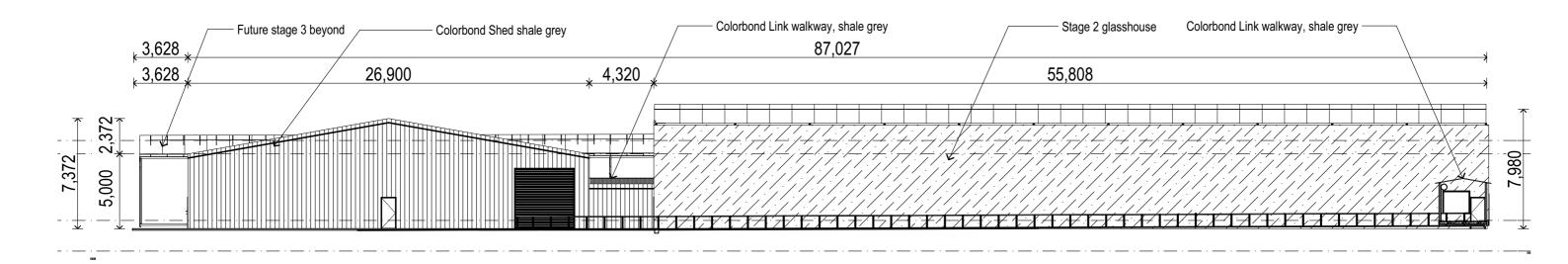
Part Proposed Northern Elevation

Scale 1:250

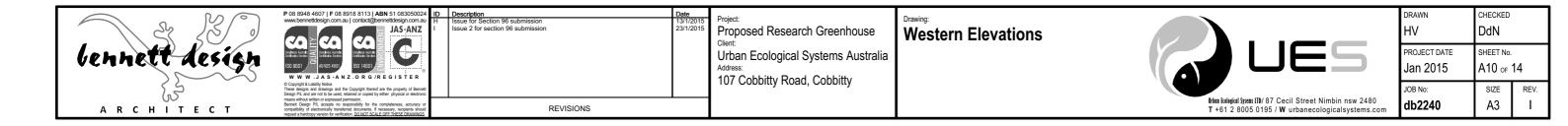


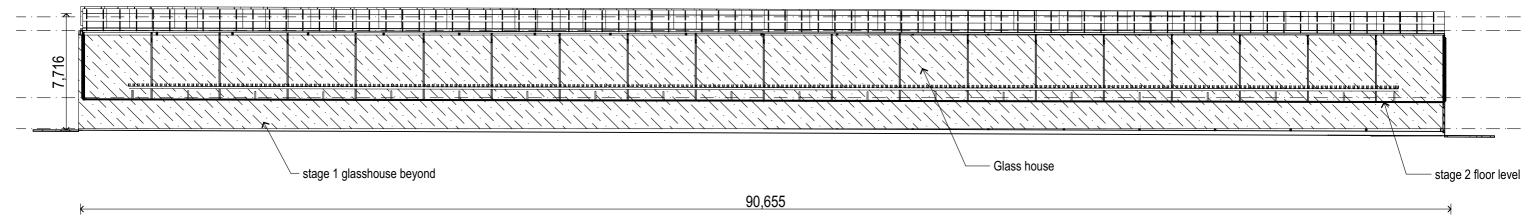


Approved Western Elevation Scale 1:250

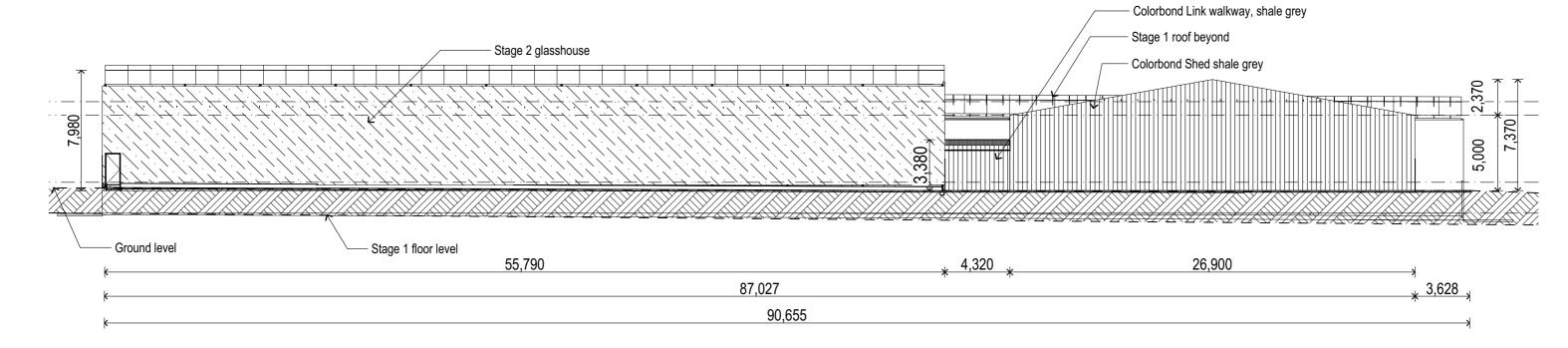


Proposed Western Elevation Scale 1:250

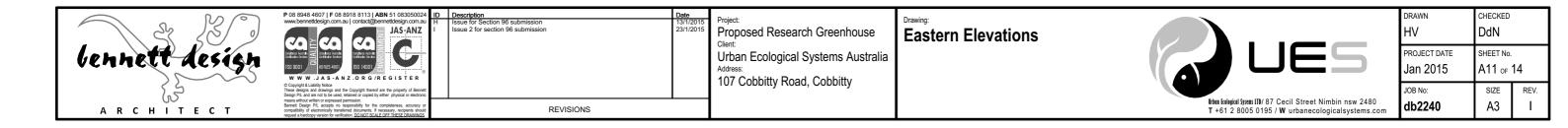


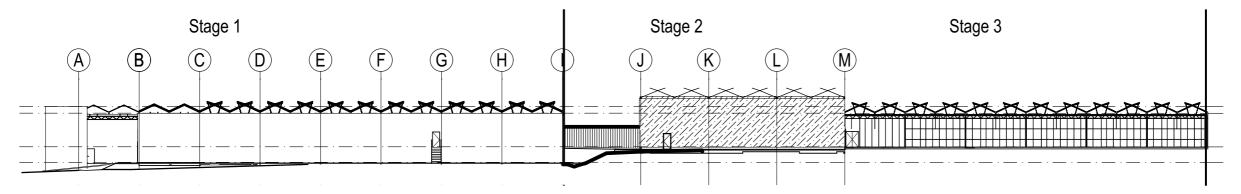


Approved Phase2 Eastern Elevation Scale 1:250



Proposed Phase2 Eastern Elevation Scale 1:250





Proposed Southern Elevavtion

Scale 1:50

